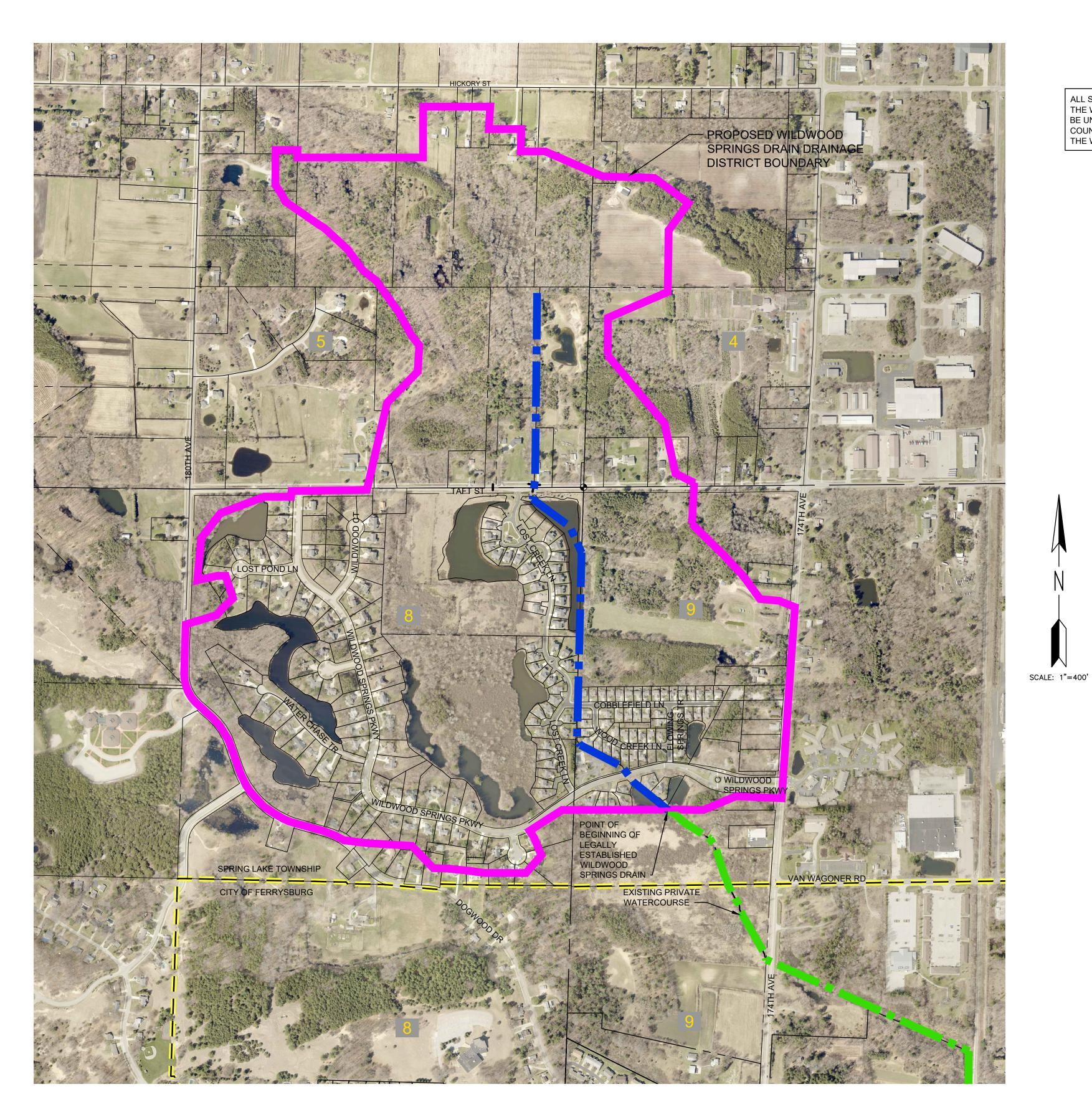


JOE BUSH OTTAWA COUNTY WATER RESOURCES COMMISSIONER WILDWOOD SPRINGS No. 5 DRAIN DRAINAGE DISTRICT STELOCATION PART OF SECTION 4, 5, 8 & 9 OF SPRING LAKE TWP, R16W, T8N, OTTAWA COUNTY, MICHIGAN



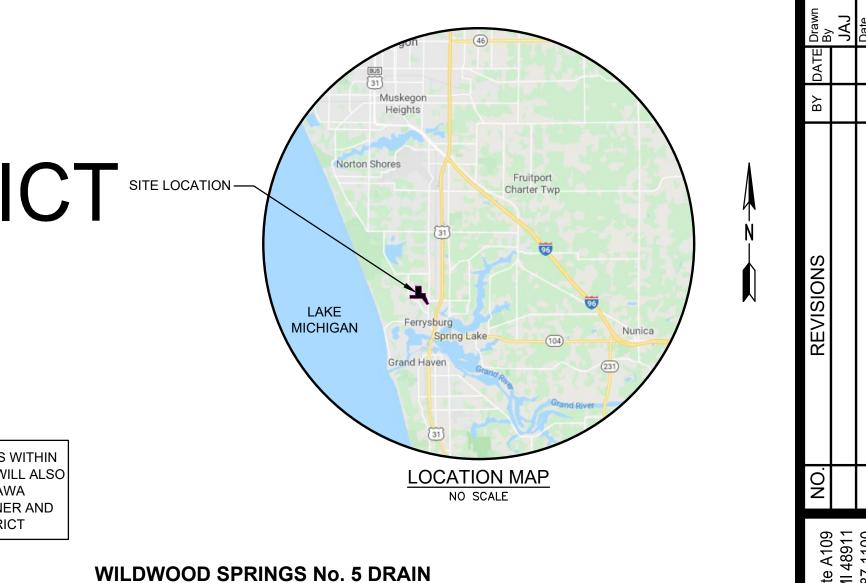
ALL STORM SEWER AND DETENTION AREAS WITHIN THE WILDWOOD SPRINGS DEVELOPMENT WILL ALS BE UNDER THE JURISDICTION OF THE OTTAWA COUNTY WATER RESOURCES COMMISSIONER AND THE WILDWOOD SPRINGS DRAINAGE DISTRICT

> BEGINNING AT A POINT ON THE PARALLEL TO THE SOUTH LINE OF SAID SECTION 4 A DISTANCE OF 643 FEET EAST AND 405 FEET NORTI FROM THE SOUTHWEST CORNER OF SAID SECTION 4, TOWNSHIP 8 NORTH, RANGE 16 WEST, SPRING LAKE TOWNSHIP, TOWNSHIP 8 NORTH RANGE 16 WEST, OTTAWA COUNTY, MICHIGAN, THENCE N 51°09' W 304 FEET, THENCE N 35°39' W 222 FEET, THENCE N 62°31' W 316 FEET, THENCE N 34°42' W 40 FEET, THENCE N 1°24' W 1255 FEET, THENCE N 24°22' W 191 FEET, THENCE N 53°36' W 309 FEET, THENCE N 6°55' E 141 FEET, THENCE N 0°34' W 1238 FEET TO THE POINT OF ENDING TOTAL LENGTH OF DRAIN BEING 3900 FEET THE BASIS OF THIS DESCRIPTION WAS THE OTTAWA COUNTY GIS MAPPING SYSTEM AND IS SUBJECT TO ITS ACCURACY



MORE PARTICULARLY DESCRIBED AS: BEGINNING AT A POINT ON THE SOUTH LINE OF SAID SECTION 5 A DISTANCE OF 1448 FEET WEST FROM THE SOUTHEAST CORNER OF SAID SECTION 5, THENCE N 13°05' E 587 FEET, THENCE N 44°29' E 292 FEET, THENCE N 3°35' E 176 FEET, THENCE N 38°24' W 84 FEET, THENCE N 28°43' W 179 FEET, THENCE N 35°45' W 149 FEET, THENCE N 35°12' W 111 FEET, THENCE N 53°02' W 108 FEET, THENCE N 36°07' W 131 FEET, THENCE N 35°56' W 42 FEET, THENCE N 47°08' W 214 FEET, THENCE N 58°29' W 43 FEET, THENCE N 55°28' W 275 FEET, THENCE N 25°46' W 50 FEET, THENCE N 34°36' W 79 FEET, THENCE N 0°19' E 235 FEET, THENCE EAST 146 FEET, THENCE SOUTH 50 FEET, THENCE EAST 840 FEET, THENCE NORTH 340 FEET, THENCE EAST 450 FEET, THENCE S 3°42' W 150 FEET, THENCE S 90°0' E 217 FEET, THENCE S 1°30' W 150 FEET, THENCE EAST 164 FEET, THENCE S 20°56' E 318 FEET, THENCE S 1°15' E 629 FEET, THENCE S 33°43' E 527 FEET, THENCE S 39°48' E 590 FEET, THENCE S 12°24' E 343 FEET, THENCE S 62°57' E 141 FEET, THENCE S 3°16' W 274 FEET, THENCE S 45°31' E 305 FEET, THENCE S 43°01' E 188 FEET, THENCE S 36°02' E 188 FEET, THENCE S 84°52' E 127 FEET, THENCE S 68°11' E 114 FEET, THENCE S 4°04' W 523 FEET, THENCE S 4°01' W 1334 FEET, THENCE S 3°06' W 597 FEET, THENCE N 46°40' W 42 FEET, THENCE N 78°39' W 164 FEET, THENCE S 68°33' W 531 FEET, THENCE N 33°49' W 584 FEET, THENCE S 80°40' W 218 FEET, THENCE N 72°17' W 131 FEET, THENCE N 29°41' W 219 FEET, THENCE S 62°52' W 185 FEET, THENCE N 54°04' W 353 FEET, THENCE N 81°59' W 91 FEET, THENCE N 83°50' W 149 FEET, THENCE N 88°06' W 107 FEET, THENCE N 44°0' W 207 FEET, THENCE N 86°29' W 303 FEET, THENCE N 82°54' W 152 FEET, THENCE N 61°45' W 63 FEET, THENCE N 68°34' W 89 FEET, THENCE N 74°44' W 193 FEET, THENCE N 72°51' W 42 FEET, THENCE N 66°31' W 45 FEET, THENCE N 59°16' W 62 FEET, THENCE N 56°35' W 92 FEET, THENCE N 42°05' W 139 FEET. THENCE N 32°01' W 46 FEET. THENCE N 25°50' W 78 FEET. THENCE N 19°33' W 245 FEET. THENCE N 32°7' W 112 FEET. THENCE N 42°19' W 73 FEET, THENCE N 48°03' W 63 FEET, THENCE N 44°50' W 34 FEET, THENCE N 47°32' W 54 FEET, THENCE N 40°41' W 42 FEET, THENCE N 31°15' W 39 FEET, THENCE N 26°21' W 21 FEET, THENCE N 20°31' W 28 FEET, THENCE N 14°20' W 30 FEET, THENCE N 08°07' W 30 FEET, THENCE N 2°15' W 23 FEET, THENCE N 1°39' E 334 FEET, THENCE N 73°8' E 218 FEET, THENCE N 40°30' E 66 FEET, THENCE N 46°42' E 89 FEET, THENCE N 17°57' W 158 FEET, THENCE S 90°0' W 57 FEET, THENCE S 77°32' W 135 FEET, THENCE N 5°16' E 283 FEET, THENCE N 37°42' E 211 FEET, THENCE N 69°23' E 313 FEET, THENCE N 89°58' E 179 FEET, THENCE N 06° 29' E 39 FEET MORE OR LESS TO THE SOUTH LINE OF SAID SECTION 5, THENCE EAST A DISTANCE OF 504 FEET TO THE POINT OF BEGINNING. CONTAINING 292.2 ACRES MORE OR LESS.

PREPARED BY: ENG., INC. DATED: 5/24/19




DRAINAGE DISTRICT **ROUTE AND COURSE DESCRIPTION** MAY 24, 2019

WILDWOOD SPRINGS No. 5 DRAIN DRAINAGE DISTRICT DRAINAGE DISTRICT DESCRIPTION MAY 24, 2019

THAT PART OF SECTIONS 4, 5, 8 AND 9, TOWNSHIP 8 NORTH, RANGE 16 WEST, SPRING LAKE TOWNSHIP, OTTAWA COUNTY, MICHIGAN,

THE BASIS OF THIS DESCRIPTION WAS THE OTTAWA COUNTY GIS MAPPING SYSTEM AND IS SUBJECT TO ITS ACCURACY.



LEGEND

- = WILDWOOD SPRINGS DRAIN DRAINAGE DISTRICT BOUNDARY
- = WILDWOOD SPRINGS DRAIN CENTERLINE
- = EXISTING PRIVATE WATERCOURSE
- = SECTION LINE OR QUARTER SECTION LINE
- = PROPERTY LINE
- = SECTION NUMBER
- - - = EXISTING CORPORATE LIMITS

DRAINAGE DISTRICT BOUNDARY & ROUTE AND COURSE EXHIBIT

BY DATE Drawn	ЛА.Ј	Date	3/20/20	Approved		te		
	, L	Dê	3/	Ap		Date		
BΥ								
REVISIONS								
NO.								
4063 Grand Oak Drive Suite A109	Lansing, MI 48911			16930 Kobbins Koad Suite 105		616.743.7070	engdot.com	
					Ĵ	veying		
						g & Sun)	
		5				Engineering & Surveying)	
		S COMMISSIONER			INAGE UISTRICT		AWA COUNTY, MICHIGAN	
		OTTAWA COUNTY WATER RESOURCES COMMISSIONE			VILUWOOU SPRINGS NO. 5 URAIN URAINAGE UISTR		PART OF SECTION 4, 5, 8 & 9 OF SPRING LAKE TWP, K16W, T8N, OT LAWA COUNTY, MICHIGAN	
		\leq			WILUWU			
	PF	OTTAWA	JE			10		
	PF 1	% OTTAWA	JE JE			3		